

Unearthing Alaska's Next Silver +

Critical Minerals Frontier

TSX-V: WAM

Ag-Pb-Zn

WATERPUMP CREEK

WPC NORTH TARGET ZONE





100% Owned with no royalties.



Capital Structure

Tight, ~30% held by Mgmt.



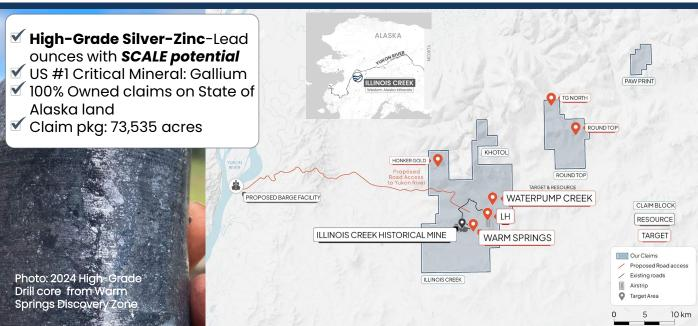
Jurisdiction Safe and supportive.

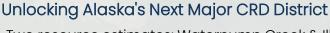


Development Straight-Forward.



Social License WAM has this.






Two resource estimates: Waterpump Creek & Illinois Creek

Evolving CRD Model:

- Zn-Pb-Ag Focus remains on Waterpump Creek South extension drilling
- system



- 2.38 M tonnes @ 980 g/t silver equivalent ("AgEq") for 75.0 Moz AgEq. The zinc equivalent is 26.32% ZnEq.*
- Attractive mining thicknesses ranging from 5 to 49 meters and widths ranging from 25 to 70 meters over a strike length of 495 meters.
- All-in discovery rate of 3,198 AgEq ozs per meter drilled.
- Robust resource that is insensitive up to a cut-off grade of 600 g/t AgEq.



Class	Tonnes	Average Grade					Contained Metal				
	(M)	Ag Eq	Ag	Zn	Pb	ZnEq	Ag Eq	Ag	Zn	Pb	Zn Eq
		(g/t)	(g/t)	(%)	(%)	(%)	(Moz)	(Moz)	(Mlbs)	(Mlbs)	(Mlbs)
Inferred	2.38	980	279	11.28	9.87	26.4	74.9	21.4	591	517	1383

Key People

Kit Marrs, B.Sc., M.Sc. – CEO, Co-Founder, Director

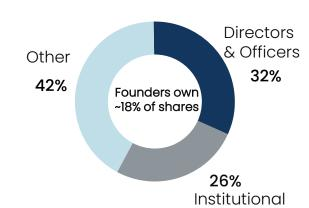
Joe Piekenbrock, B.A., M.Sc. – Chief Exploration Officer

Sage Langston-Stewart, B.Sc., M.Sc. – Principal Geologist

Technical Advisors

Dr. Peter Megaw, Ph.D Darwin Green, B.S.c., M.Sc., P.Geo

Public Issued Shares	42.0M
Restricted Founders Shares (Cost Base \$0.60 to \$0.90) (As-Converted*)	22.5M
Options & RSU's	6.0M
Warrants (\$3.10, 2.30, 0.65 0.90)	18.7M
Fully Diluted	89.2M



^{*}Non-trading shares owned by US shareholders

^{*}visit website for more information